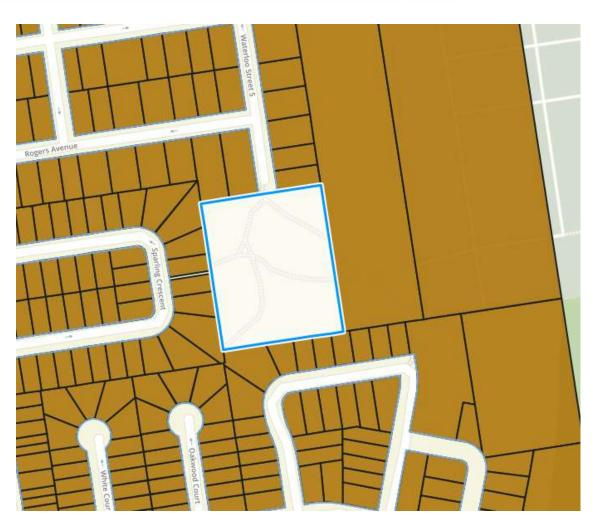


# Strategic Priorities Committee June 20, 2017 PW 34-2017 Sparling Bush Visual Aids

# **Sparling Bush - Map**





# **Sparling Bush - Dumping - Yard Waste**








# Sparling Bush - Dumping - Yard Waste








# **Sparling Bush - Improper Use**






# **Sparling Bush – SW - Encroachment**





# **Sparling Bush - W - Encroachment**





# **Sparling Bush - W - Encroachment**






# **Sparling Bush - NW - Encroachment**





# **Sparling Bush - NE - Encroachment**







# **Sparling Bush - S - Encroachment**





# Sparling Bush - Interior - Native Species





# Sparling Bush – SE & NW – Interior Invasive Species






# **Sparling Bush – Interior – NE Invasive Species**






# **Sparling Bush – Cemetery SE Entrance**





# **Sparling Bush – Cemetery SE Entrance**



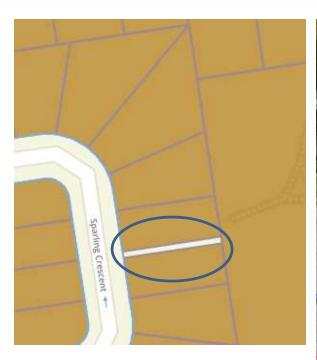


# Sparling Bush - Waterloo St. Entrance





# Sparling Bush - Sparling Crescent Entrance







ST. MARYS

# **Sparling Bush – Improvised Trails**



#### Official Path



#### Improvised Paths







#### **Sparling Bush - Tree Management**





# **Sparling Bush – Blocking Improvised Trails**



ST. MARYS

# **Sparling Bush – Blocking Improvised Trails**



ST. MARYS

# **Sparling Bush – Sample Property Markers**
















# **Sparling Bush – Trail Extension to East**





# Sparling Bush – 2017 Bush Augmentation Rotary Partnership

























#### **Trail Encroachment**



